

Figure 17 **Cheyenne** 1890. PAM




Figure 18 Alpha, c.1878. PAM



Figure 19 **North West** at Brandon, 1882. PAM




Figure 20 Steamboat Landing from <u>Picturesque Canada</u>




Figure 21 **Marquette**, c.1883. PAM



Figure 22 Steel Steamboat under construction Saskatchewan Archives Board Photograph R-B3371



Figure 23 **Marquis**, c.1884. PAM



Figure 24 Marquis, Prince Albert, c.1900. PAM



Figure 25 Manitoba, NWT 1885. Western Canada Pictorial Index




Figure 26 Norway House Landing, the **Colvile**, from <u>Picturesque Canada</u>



Figure 27 **Colvile** moored to dock made from (former **Chief Commissioner**) at Lower Fort Garry. National Archives of Canada, Geological Survey Collection




Figure 28 **Princess.** PAM




Figure 29 Lumber raft with sails, Lake Manitoba, 1891. PAM




Figure 30 Saskatchewan, 1882. PAM




Figure 31 Saskatchewan, c.1890. PAM